







Who Should Request Access?



Any individual completing curb ramp inspections should request access to Survey123

This includes:

- Project Managers
- Project Engineers
- Inspectors
- Consultants performing inspections









Step One: Click "Request Access to Survey123 for ArcGIS"









Step Two: Complete the Form

Request Survey123 Curb Ramps
Access
Use this form to request a user account for Survey123 for ArcGIS to access CDOT's Curb Ramp Inspection Survey.
Please be sure your EMAIL ADDRESS IS CORRECT as this will be used to identify your account and send communications.
In order to receive access to Survey123, you must be a CDOT employee or consultant who is actively working on a curb ramps project.
* Required
First Name *
Your answer
Last Name *
Your answer
Email Address *
Your answer
Date Access Required By (at least one week from date of request) * Date mm/dd/yyyy

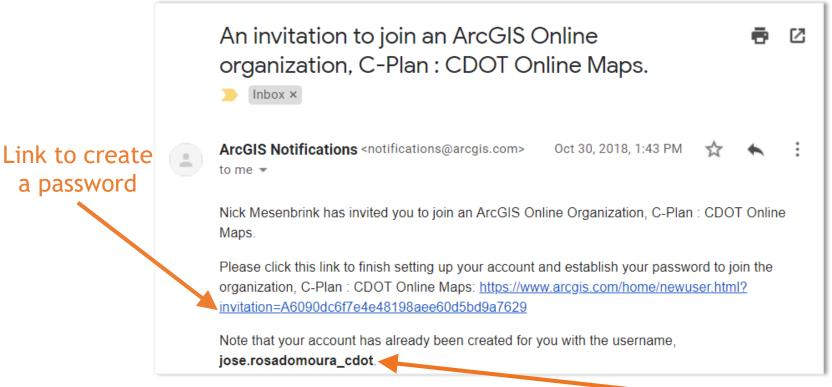
- Double check all of your information is correct
- Allow at least two days to receive your username via email







After submitting your request, you will receive an email from ArcGIS with your username and a link to create a password



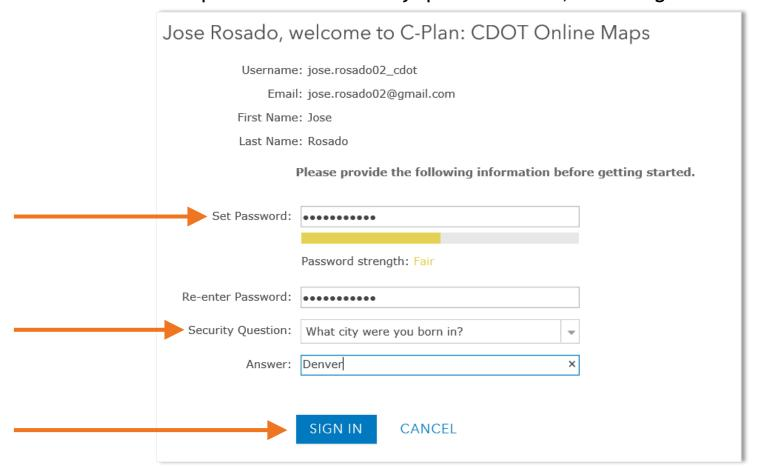
Username







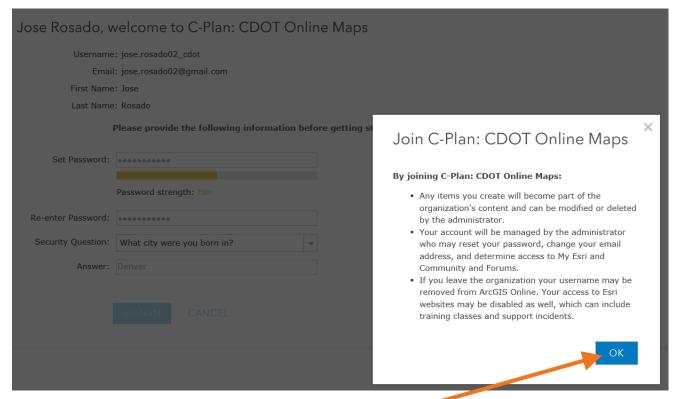
After clicking the link to create a password, you will be taken to a webpage to create a password and security question. Then, click "Sign In"











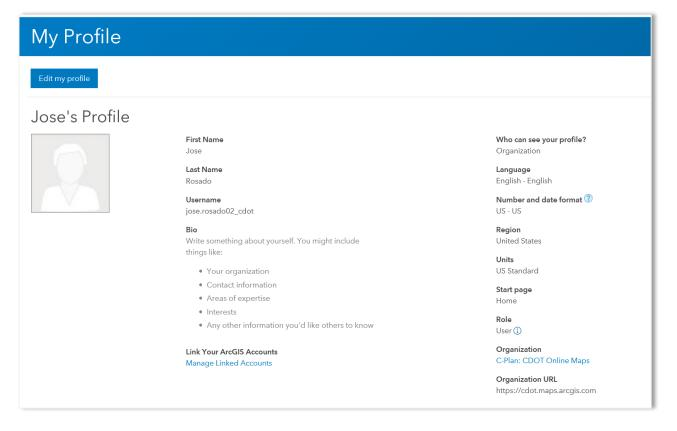
Read the terms and click "OK"







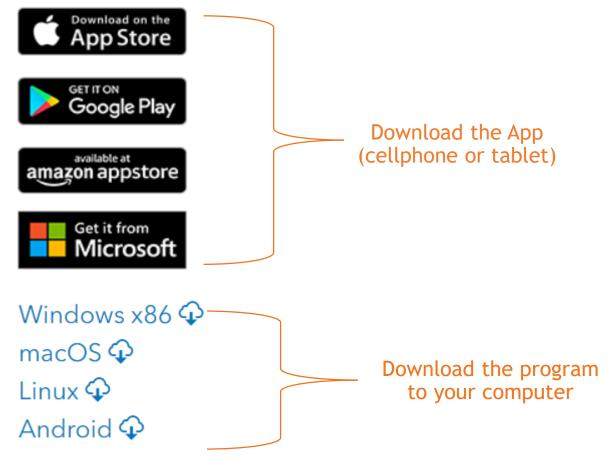
After clicking "OK" you will see your profile







Step Seven: Download the App/Program

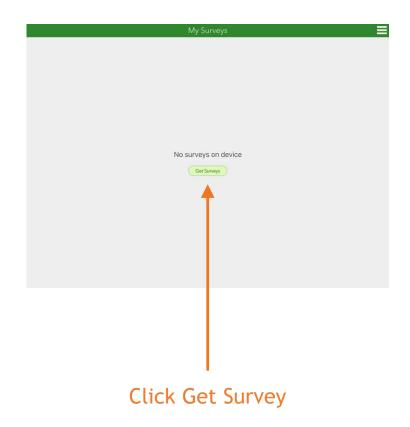






8 Step Eight: Sign in and Get the App

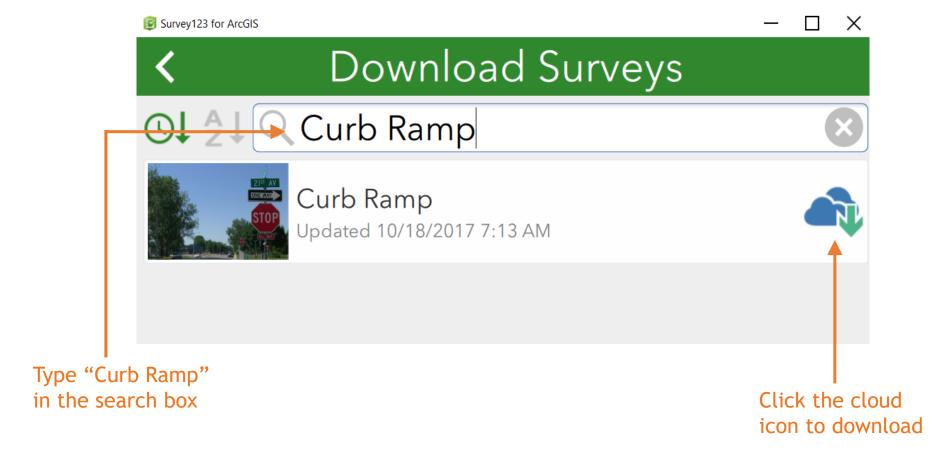








9 Step Nine: Search the app to download your survey

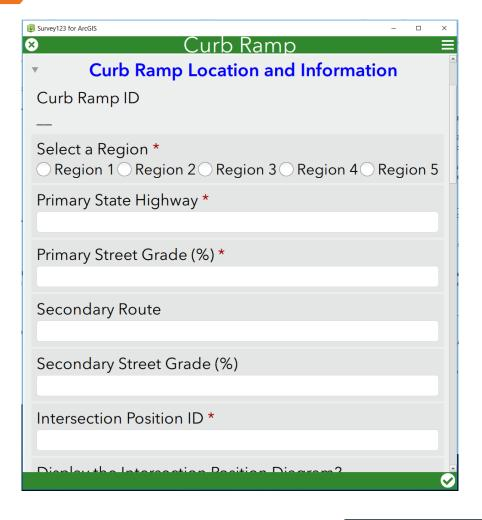








Step Ten: Begin with the Survey



Questions about Survey 123 for ArcGIS?



COLORADO

Department of Transportation

Jose Rosado Moura ADA Title II Technician

Jose.rosadomoura@state.co.us 2829 W. Howard Place, Suite 139 Denver, CO 80204